

### BANAGHER COLLEGE

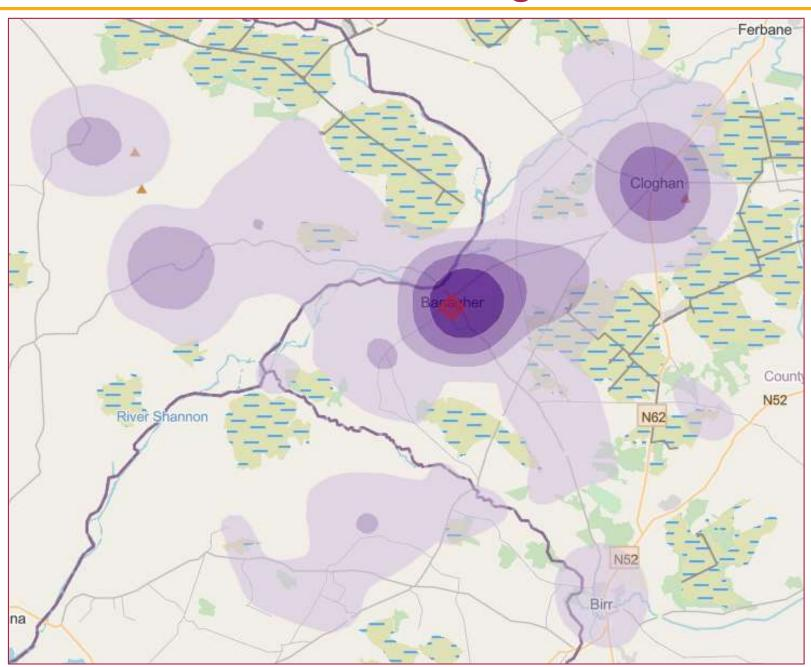
### SAFE ROUTES TO SCHOOL PARENT SURVEY MAPPING

Prepared by: Tracey Lydon

Date: December 2021

# Banagher College Where students are travelling from







High density of students travelling from this area

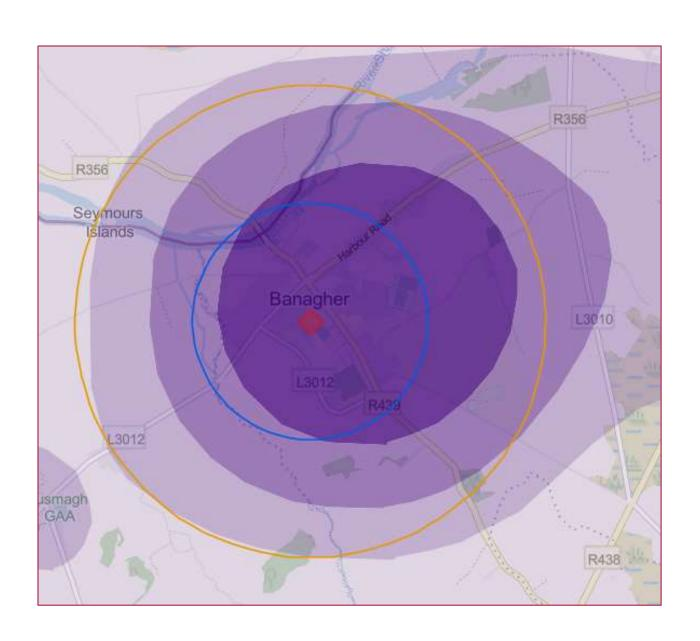
Low density of students travelling from this area

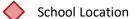


#### **Banagher College**

#### 1km & 2km distances from the school







High density of students travelling from this area

Low density of students travelling from this area

1km distance from School

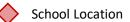
2km distance from School



#### Banagher College Routes which take15 minutes walking from school







High density of students travelling from this area

Low density of students travelling from this area

1km Radius from School

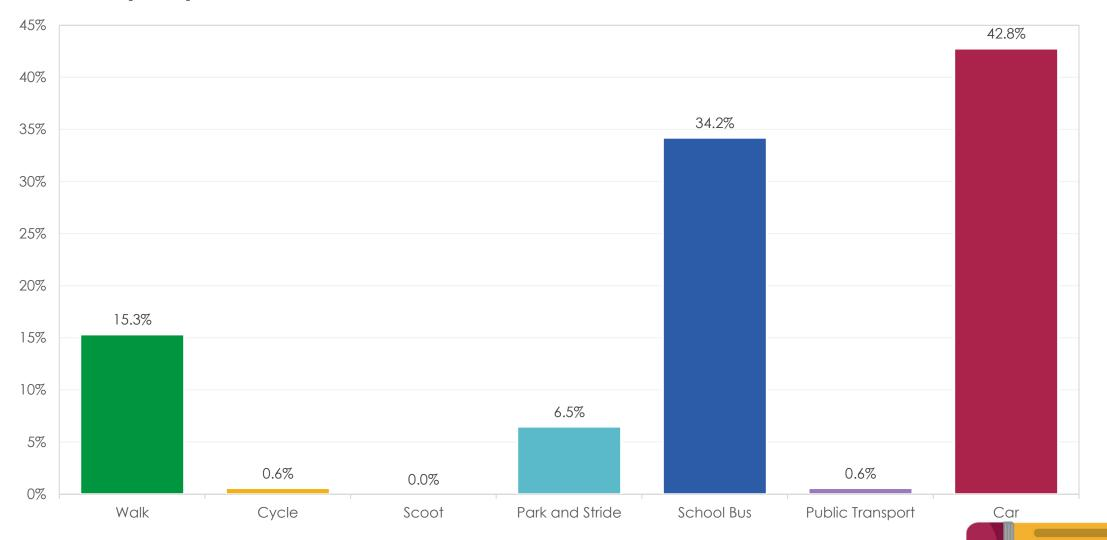
Routes which take 15min walking time from School



# Banagher College How students are travelling to school



How students usually travel to school (shown as percentages) – all survey responses – 339 students

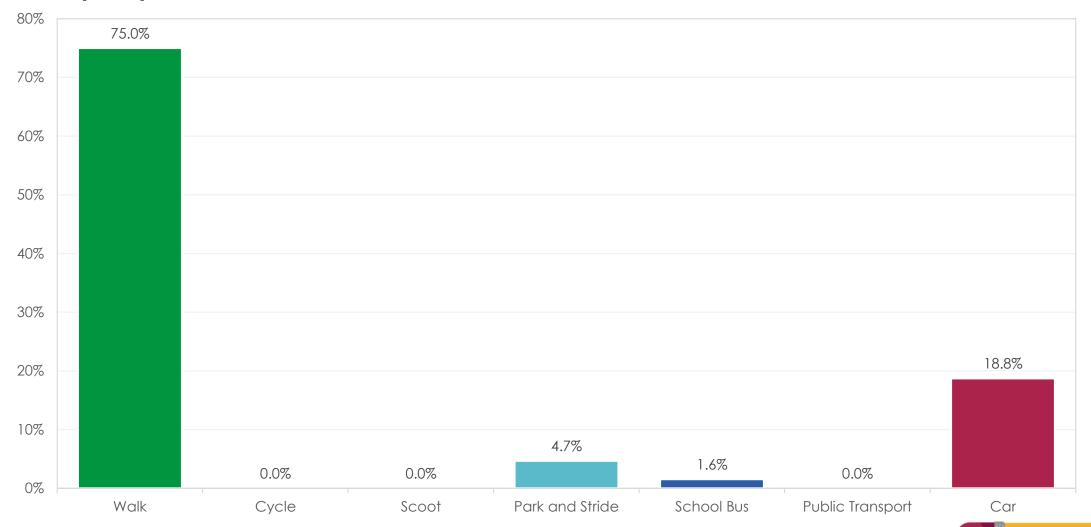


#### **Banagher College**

## SAFE ROUTES TO SCHOOL

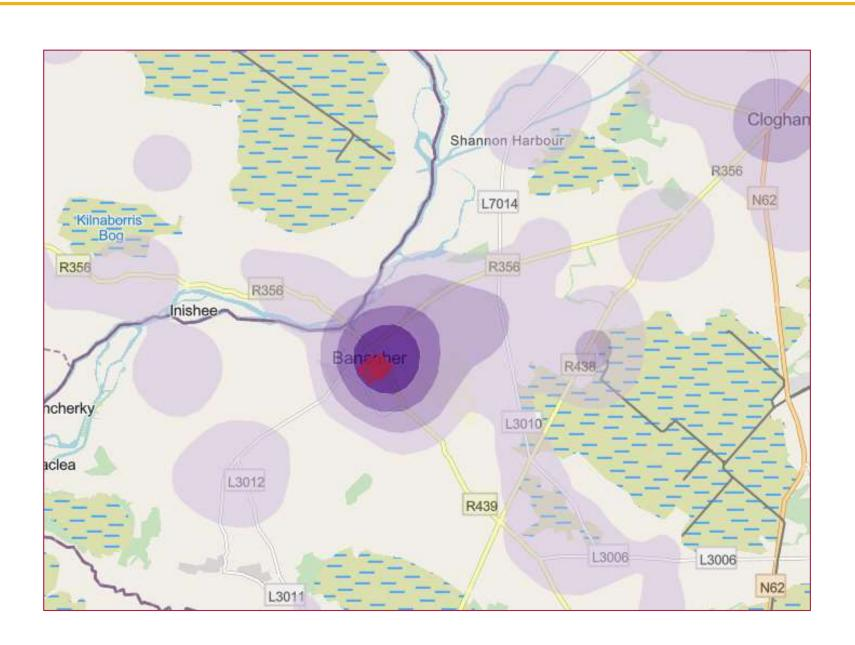
#### How nearby students are travelling to school

How students usually travel to school (shown as percentages) – survey responses within 1km radius from school – 64 students



## Saint Rynagh's NS & Banagher College combined Where students are travelling from







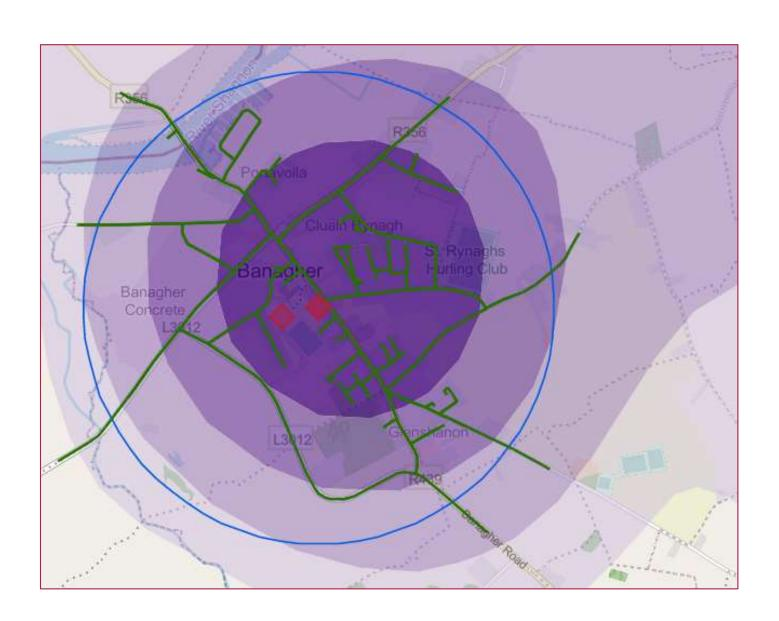
High density of students travelling from this area

Low density of students travelling from this area



## Saint Rynagh's NS & Banagher College combined Routes which take15 minutes walking from school







High density of students travelling from this area

Low density of students travelling from this area

1km Radius from School

Routes which take 15min walking time from School





#### End of Document

